

DISTRIBUTORS

www.3Dsurvey.si/contact

info@3dsurvey.si support@3dsurvey.si

HEAD OFFICE

Modri Planet d.o.o. Vojkova 45 SI-1000 Ljubljana +386 41 632 038



SURVEYING



LIKE NEVER BEFORE

www.3Dsurvey.si Mapping and Aerial Image Processing Software for Land **Surveying Specialists**

3Dsurvey | ECOSYSTEM



3Dsurvey Pilot



3Dsurvey



3Dsurvey Viewer



Mapping and Aerial Image Processing Software

Any drone, any camera | Survey-grade accuracy | Surveyors for surveyors



LIFETIME PROFESSIONAL SURVEYING TOOL

SURVEYORS FOR SURVEYORS

3Dsurvey is developed based on 300+ land surveying projects. Tailored to serve specific surveyors' needs. Cut fieldwork time by up to 100 times

ANY DRONE, ANY CAMERA

Supports any drone & any camera/sensor. Works for aerial & terrestrial data acquisition methods. rTK- and EXIF GPS-ready for instant telemetry data import.

PROFESSIONAL TOOL FOR DAILY USE

Best price-performance digital surveying tool in the market.

Combine with 3Dsurvey Pilot and 3Dsurvey Viewer to get the complete solution:
Capture > Process > Analyze > View & Share.

CM-GRADE ACCURACY

Capture and recreate natural environment in digital form and survey from the office. Achieve high-resolution outputs with cmgrade accuracy.

HYBRID PROCESSING ENGINE

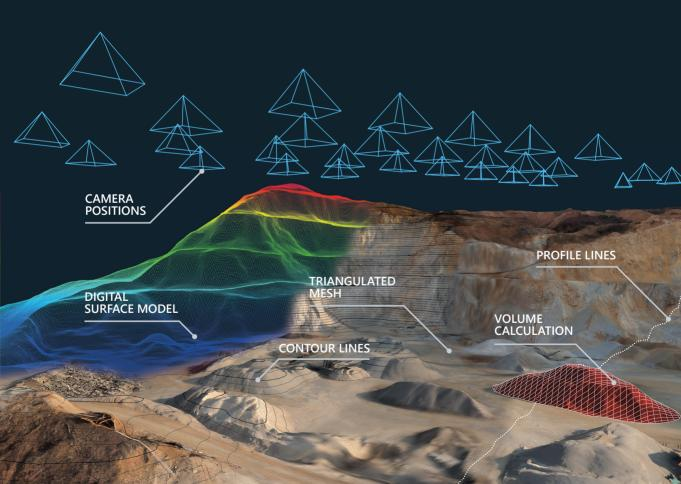
Improved engine that utilizes both CPU and GPU for up to 15x faster image processing time. Large dataset support - 1000+ hi-res images.

COMPATIBLE WITH THIRD-PARTY SOURCES


Supports working with any third-party point clouds, data from LiDAR, Sonar, SLAM, terrestrial scanners. Seamless workflow for further combination with photogrammetric point clouds.

Introducing a new land surveying experience.

Take full control over your workflow and achieve cm-grade accuracy leading to **high-performance results.**



FUNCTIONALITIES



ORTHOPHOTO

- High-resolution, georeferenced orthophotos. Ideal for daily land surveying projects.
- Use orthophoto, contour lines, elevation models to create professional survey maps.
- Compatible with any GIS or CAD software.



VOLUME CALCULATION

- Calculate volumes of excavated material in seconds with cm-grade accuracy.
- Compare and calculate multiple measurements over time or on the fly.
- 3D visualization and multi layer volume/stockpile change detection.

POINT CLOUD & INTERACTIVE 3D MEASUREMENTS

- Interactively measure any detail in 2D or 3D. Slope, elevation, size, distance.
- Advanced point cloud generation.
 Millions of points metric, realistic colours, spatial orientation.
- Customize results with adjustable base height and bounding boxfeatures and other objects.



MEASURING TOOLS

measure distances in 2D and 3D



CROSS SECTIONS

create vertical cross-sections from point cloud data



AUTOMATIC CLASSIFICATION

automatically classify points



CONTOUR LINES

instant creation of terrain topography



FUNCTIONALITIES



CROSS SECTIONS

- Create vertical cross-sections from point cloud data.
- Draw a definition line and calculate a single vertical cross-section or calculate multiple transverse profiles with user-defined intervals.
- One-click export to PDF or DXF.



EXPORT TO ANY THIRD-PARTY SOFTWARE

- Quick export to Google Earth [kml, kmz].
- Wide range of export formats for CAD or any other third-party software compatibility [tiff, geotif, jpeg, png, pdf, ply, las, txt, xyz, koo, dxf, etc.].
- Further visualization in BIM software [dxf, obj].

CAD TOOLS

- > 2D and 3D CAD drawing tools.
- DXF file import/export for any third-party software compatibility.
- Draw CAD sketches/lines and topo maps directly over textured models and/or point clouds.









Mission Planning Mobile App

Transform your drone into accurate surveying tool









GRID

Single/Double Grid for mapping of rectangle areas.

POLYGON

Mapping of advanced/irregular shaped areas - additional area shapes and advanced settings.

ROAD


Developed specifically for simple and effective road, rail & corridor mapping.

FIRST ON THE MARKET

CIRCLE

Circular mission for object mapping - always facing your point of interest for object 3D model reconstruction.

- 1 Plan your mission flight plans for different needs.
- 2 Automated drone flight & image acquisition.
- 3 Telemetry and live camera feed during the mission.
- 4 Simple workflow with 3Dsurvey's processing software.





2D & 3D Project Viewing App

View, share & explore projects





BASIC FUNCTIONS

- Import finalized 3Dsurvey projects to be explored by your clients.
- Use the Viewer to import partial results for further investigation and elaboration.
- Share 3D projects with your team and stakeholders for better visualization and control
- Perform simple digital surveying functions, extract coordinates, measure from images.
- Supports any third-party sources, point clouds and 3D models.

- 1 View, Share and Visualize 2D & 3D projects.
- 2 Empower your team and clients to work directly with highly representative 3D data.
- 3 Perform measurements and extract information for further exports and reporting.



Let technology take over.

Dedicate your time to what matters. **Results**.

WHY CHOOSE 3DSURVEY?

Take advantage of our 20+ years of land surveying experience. Enjoy local support and personal training throughout your project life-cycle with 3Dsurvey's worldwide distribution network.

FULL SUPPORT



Call us

+386 41 632 038



Email us

support@3dsurvey.si



One-on-one online training



Response time < 24 hrs

Developed by surveyors for surveyors

One time purchase, **lifetime value**

Regular software upgrades

Free personal training

